


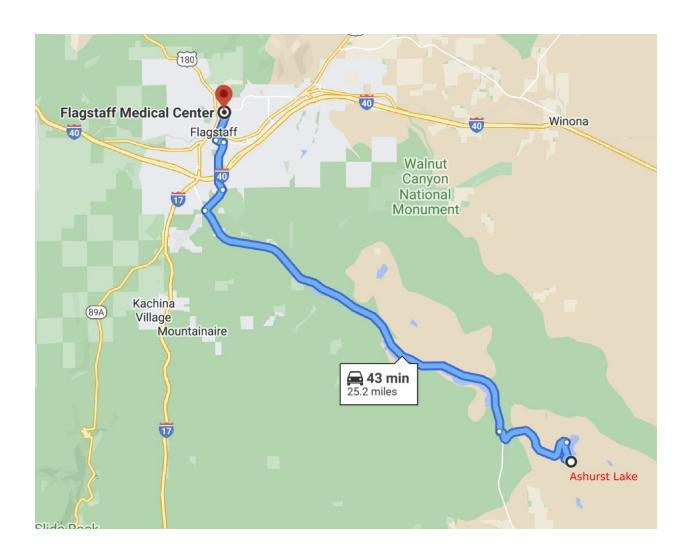
Orienteering Event Safety Plan Ashurst Lake South, Coconino National Forest, Arizona



Event Director		Cell:
Cell Reception	Coverage maps indicate cell phone reception is 1 to 2 bars. 911 reception is likely available from the event start/finish location as well as most parts of the course(s).	
Emergency Medical Service	Ambulance Police Fire Search	911 (reception is spotty and unreliable) Contact Sheriff at lake marina
For Responders	Event Location - Registration Table The event start/finish is located at the parking area at the south end of Ashurst Lake. Turn right at the "T", then continue 1.1 miles down the west side of the lake to reach the parking area at the south end of the lake.	
Event Location (UTM)	463160E,3874386N, 12N	
Event Location (Lat/Long)	35.011436, -111.403774 35°0'41.2"N 111°24'13.6"W	
Event Location (Directions)	 Travel east/southeast on Lake Mary Road for 20 miles to Forest Service Road 82E (FS82E). Travel east on FS82E approximately 5 miles to Ashurst Lake. This is an all-weather gravel road. Upon arriving at Ashurst Lake, turn right, then continue 1.1 miles to the parking area at the south end of the lake. 	
Contacts		
Local Emergency Room Hospital	Flagstaff Medical Center (928) 779-3366 1200 N Beaver Street, Flagstaff, AZ 86001	Approximately 25 miles Directions: see Attachment 1 and 2
Park Ranger	Coconino National Forest Supervisor's Office (928) 527-3600 - non emergency 1824 S. Thompson Street, Flagstaff, AZ 86001	
Sheriff Department	Coconino County Sheriff's Department (928) 774-4523 – non emergency 911 E Sawmill Rd, Flagstaff, AZ 86001	Approximately 24 miles Directions: see Attachment 3 and 4
Fire Department	Apache Junction Fire District Station 261, (480) 982-4440 1135 W Superstition Blvd, Apache Junction, AZ	

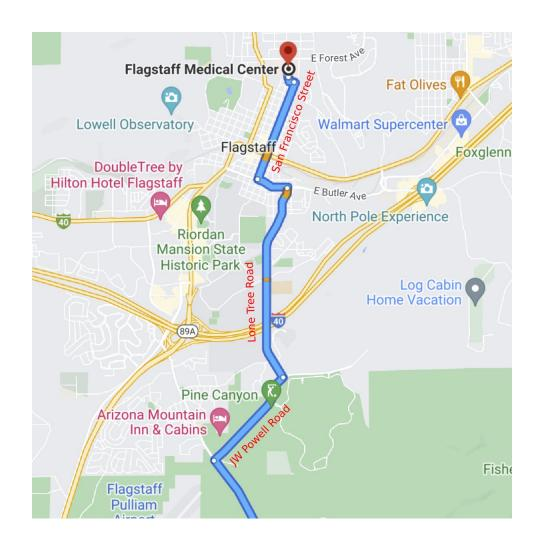


Attachment 1 Map to Local Emergency Hospital - Overview Map



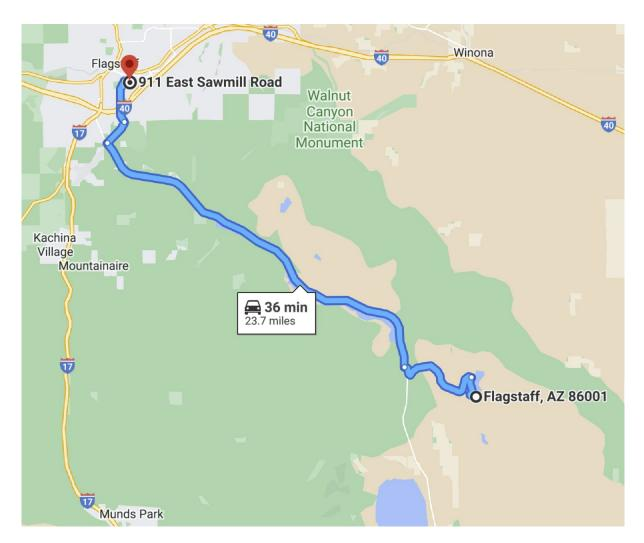


Attachment 2 Map to Local Emergency Hospital - City Streets Map





Attachment 3 Map to Sheriff's Department - Overview Map





Attachment 4 Map to Sheriff's Department - City Streets Map

